

GLEN EIRA CITY COUNCIL

BENTLEIGH

BENTLEIGH EAST

BRIGHTON EAST

CARNIEGIE

CALII FIFI D

EL STERNIMICA

GARDENIVALE

GLEN HUNTLY

MCKINNON

MURRUMBEENA

ORMOND

CT VII DA EACT

GLEN EIRA ROAD MANAGEMENT PLAN 2021



Plan adoption record

Version	Date	Comment	
3	25 Nov 2014	Adopted by Council resolution	
4	16 Oct 2018	Adopted by Council resolution	
5	26 Oct 2021	Adopted by Council resolution	

Approval	Name	Signature	Date
CEO	Rebecca McKenzie		

This *Plan* and Appendices are available for inspection, free of charge and in hard copy format, during office hours: 8.30am to 5.00pm each working day at:

Customer Service Centre Glen Eira City Council Corner Glen Eira and Hawthorn Roads Caulfield, Victoria

TABLE OF CONTENTS

1		INTRODUCTION	5
	1.1	Background	5
	1.2	About this Road Management Plan	5
	1.3	Key stakeholders	7
	1.4	Responsibilities for Road Management Plan implementation	7
	1.5	Queries and comments	7
	1.6	Content of the Plan	8
2		GENERAL REQUIREMENTS	9
	2.1	Road-related infrastructure included in this Plan	9
	2.2	Infrastructure not included in this Plan	9
	2.3	Demarcation and transfer of responsibility	10
3		LEGISLATIVE CONTEXT	15
	3.1	Legislative basis for the Plan	15
	3.2	Council responsibilities	15
	3.3	Obligations of road users	16
	3.4	Effect of Road Management Plan	16
	3.5	Roads and ancillary areas subject to this Plan	17
4		ROAD REGISTER	19
	4.1	Requirement to list classification	19
	4.2	Information in Council's Register of Public Roads	19
	4.3	Road classification	20
	4.4	Pathway classification	20
	4.5	Roads and rights of way not listed in the Register	21
5		PERFORMANCE STANDARDS DETERMINED BY COUNCIL	22
	5.1	Objectives of performance standards	22

Road Management Plan 2021

	5.2	Standards relating to inspections	22
	5.3	Defects and condition inspections	22
	5.4	Emergency response	23
	5.5	Force majeure	24
6		MANAGEMENT SYSTEM	25
	6.1	Legislative provision	25
	6.2	Council's management system	25
	6.3	Dealing with customer requests	26
7		MANAGEMENT TACTICS	27
	7.1	Council's road-related programs	27
	7.2	The inspection programs	27
	7.3	The repair programs	27
	7.4	Maintenance/reconstruction/renewal programs	28
	7.5	Plan does not always require action on part of Council	29
8		SUPPORTING DOCUMENTS	30
	8.1	Technical guides	30
	8.2	Council documents and procedures	30
	8.3	Asset management plans	31
	8.4	Updating and improving this Plan	31
		Appendix 1 – Asset inspection types	32
		Appendix 2 – Inspection frequencies	33
		Appendix 3 – Intervention levels and response times (from receipt of	34
		report by Council)	
		Appendix 4 – Roadside vegetation inspection frequencies and response	36
		times	
		Appendix 5 – Council work flows	37
		Glossary	38

Road Management Plan 2021

1. INTRODUCTION

1.1 Background

The City of Glen Eira is custodian of an extensive range of assets. This includes the roads and Council assets within the road reserve for which it has responsibility under the *Road Management Act 2004* (the "*Act*").

The road network within the City of Glen Eira consists of:

- 498 kilometres of Council roads and constructed rights of way that include:
 - 832 kilometres of kerb and channel; and
 - 867 kilometres of pathways
- 95 kilometres of arterial road carriageways which are the responsibility of and managed by VicRoads but for which Council maintains the pathways.

The *Act* provides that Council, as a road authority under the *Act*, may publish and adopt a Road Management Plan. In accordance with section 50 of the *Act*, the purposes of this *Plan* are:

- "(a) to establish a management system for the road management functions of a road authority which is based on policy and operational objectives and available resources; and
- (b) to set the relevant standard in relation to the discharge of duties in the performance of those road management functions."¹

This document is Council's Road Management Plan ("Plan").

1.3 About this Road Management Plan

This *Plan* details the decisions Council has made to manage safety risks associated with the public roads and pathways for which it is responsible.

In particular, this *Plan* sets out the times within which and the standards to which Council will:

- inspect for defects;
- maintain (appropriate temporary repair); and
- repair (appropriate permanent repair)

the roads and the road (including road-related) infrastructure for which Council is responsible.

This *Plan* balances the needs of road users against the limited resources available to Council, taking into account the many other services that Council, as a Local Government Authority, is required to deliver.

This *Plan* is otherwise based substantially on factors or constraints which are financial, economic, political, social or environmental. Figure 1 shows the extent of the municipality.



Figure 1: Map of the municipality

Council uses the available resources to carry out inspections, repairs and maintenance under a number of programs. These can be divided into two main categories of defect and maintenance.

Details of these programs are set out in this *Plan* at section 6.3

1.3 Key stakeholders

The key stakeholders in this *Plan* include:

- · community;
- residents and businesses abutting and using the road network;
- users of motor vehicles;
- pedestrians;
- · cyclists and other light vehicle users;
- VicRoads as the State road authority;
- adjacent municipalities;
- emergency services (police, fire, ambulance, SES);
- special interest groups e.g. RACV and Chambers of Commerce;
- insurers: and
- other Infrastructure Managers with assets in the road reserve.

1.4 Responsibilities for Road Management Plan implementation

The Chief Executive Officer has responsibility for assigning the roles and responsibilities of the appropriate Council staff for the purposes of implementing the requirements of the *Act* and this *Plan*.

1.5 Queries and comments

Any gueries or comments in relation to this *Plan* should be directed to:

Manager Projects and Infrastructure Glen Eira City Council PO Box 42 Caulfield South Victoria 3162

1.6 Content of the Plan

In accordance with section 52 of the Act, this Plan incorporates:

- the relevant standards determined by Council¹ in relation to the discharge of Council's duties in the performance of its road management functions; and
- details of the management system that Council has implemented and proposes to implement in the discharge of its duty to those public roads for which Council is the coordinating or responsible road authority.

-

¹ Section 51 of the *Act* provides that Council may determine standards by including them in this *Plan*.

2. GENERAL REQUIREMENTS

2.1 Road-related infrastructure included in this Plan

Within a local road reserve, Council is responsible for road and supporting infrastructure. The infrastructure in this *Plan* includes:

- road pavement;
- on-road car parking;
- sealed laneways;
- traffic management devices;
- signs;
- roadside infrastructure such as pedestrian guide-rails;
- safety barriers and bollards;
- footpaths and shared pathways;
- below-ground Council drainage systems incorporating pits and pipes necessary for the safe use of roads for which Council is responsible; and
- surface drainage including kerb and channel, trees and road-side vegetation.

2.2 Infrastructure not included in this Plan

The following Council-owned infrastructure is not incorporated in this *Plan*:

- off-road car parks;
- Council-owned lighting; and
- · retaining walls.

Other infrastructure not incorporated into this *Plan* includes other Infrastructure Manager assets located within the road reserve:

- water authorities sewer pits trenches and pipes, water supply valves, hydrants, pipelines and signage;
- gas authorities pits, pipelines and signage;
- electricity authorities poles, overhead electric cables, sub-stations and pits;
- road authority (Department of Transport) road pavements and surfaces, hard stand areas, kerb and channel and signage;
- rail authority (VicTrack) railway tracks, crossings and signage;

- tramways tracks, overhead wires and tram shelters, hardstand areas and signage;
- telecommunications authority (Telstra) poles, overhead cables, pits and payphones; and
- telecommunications authority (Optus) poles, overhead cables and pits.

2.3 Demarcation and transfer of responsibility

The process of handing over declared main roads to the Department of Transport (previously VicRoads) took place on June 30, 2004.

Council is not responsible for the following road types within the municipality:

- owners corporation (formerly body corporate);
- private;
- Department of Transport (previously VicRoads);
- VicTrack; and
- roads belonging to adjacent Councils, unless a Memorandum of Understanding has been agreed between Council and the municipality responsible for the road.

2.3.1 Arterial roads

The Department of Transport (previously VicRoads) is the coordinating road authority for all arterial roads in the municipality. The Code of Practice for Operational Responsibility of roads defines the demarcation of responsibility for arterial road reserves as described below:

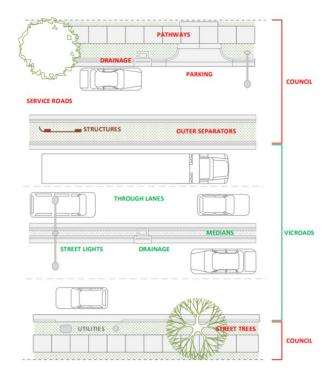


Figure 2: Demarcation for arterial roads

- service roads from the back of kerb to the property line;
- pathways on arterial Road Reserves, from the back of kerb to the property line;
- stormwater drainage in accordance with the network owner.

2.3.2 Boundary roads and agreements

Boundary roads maintained by Council on behalf of adjoining municipalities are maintained to the standards set out in this *Plan*. Roads covered by Agreements and Memoranda of Understanding are:

Boundary roads	Adjoining Council	
Hotham Street	Port Phillip City	
Inkerman Road	Port Phillip City	
Orrong Road	Port Phillip City	
Poath Road	Monash City	
Thomas Street	Bayside City	

Table 1: Boundary roads by municipality

Council is able to enter into agreements with other road authorities and utilities where the other parties have an interest in or have assets that are located in a road for which Council is responsible. Agreements made between Council and any other party can be found in Council's Register of Agreements.

2.3.3 Council is not responsible for private assets or works

A number of private assets exist within or adjacent to roads in respect of which Council does not have an obligation, and this *Plan* does not impose any obligation. These assets include:

- private or illegal landscaping works;
- private roads, driveways, laneways and car parks associated with private developments; and
- stormwater drains or connections from private properties.

2.3.4 Vehicle crossovers

When vehicle crossovers are constructed as part of the initial civil construction works, the location and type of vehicle crossover is approved as part of the road and drainage drawings for the subdivision. These works are then inspected by Council to ensure the works are constructed in accordance with the approved plans.

For modifications to existing vehicle crossovers, the resident applies to Council for approval. If approved, a permit to undertake the works is issued. The modifications are assessed to ensure there are no safety issues or conflict with existing assets. If the modifications are approved, the works are inspected by Council.

Council is responsible for the maintenance of the footpath area and channel section of the crossover. The footpath area and channel section of the crossover are maintained to the same standard for inspection, defects and repair of the similar assets in the Register.

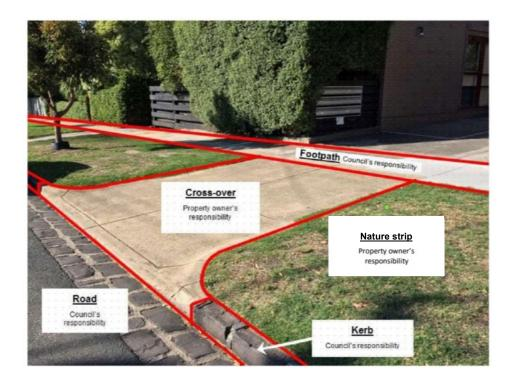


Figure 3: Vehicle crossover responsibilities²

2.3.5 Rail crossings

Rail crossing safety is seen to be a joint responsibility between road and rail authorities with clear boundaries between Council and rail authority responsibility. Safety interface agreements have been put in place between both Council, the rail authority and in some cases the Department of Transport to clearly define responsibilities in regard to management of rail crossing safety and associated infrastructure.

Rail Infrastructure Manager	Demarcation (m)
Metropolitan (Metro Trains)	2.135
Interstate (ARTC)	2.44
Intrastate (V/Line)	2.44

Table 2: Distance from crossing to Council's responsibility

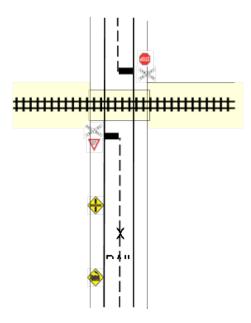


Figure 4: Demarcation at rail crossings

The municipality has two railway crossings to be removed under the State Government's railway crossing removal projects. These railway crossings are tabulated below. These crossings are expected to be removed in the life of this *Plan*:

1	Neerim Road at Glen Huntly
2	Glen Huntly Road at Glen Huntly

Table 3: Rail crossings yet to be removed

3. LEGISLATIVE CONTEXT

3.1 Legislative basis for the Plan

3.1.1 Provisions of the Act

This *Plan* is prepared in accordance with Division 5, sections 49 to 55 of the *Act*.

This *Plan* also reflects the purposes and objectives of the Council as specified under sections 3A and 3C of the *Local Government Act 2020*. Other legislation which relates to this *Plan* includes the *Road Safety Act 1986* (as amended), the *Transport (Compliance and Miscellaneous) Act 1983* and Council's *Local Law 2019*.

3.1.2 Codes of practice

The following Codes of Practice which exist under the *Act* will be complied with by Council to the extent they are relevant to Council:

- Operational Responsibility for Public Roads this Code provides guidance in determining the physical limits of operational responsibility between road authorities for the different parts or elements within the road reserve of public roads;
- Management of Infrastructure in Road Reserves this Code provides guidance for road authorities and utilities in planning and managing their infrastructure in Road Reserves, e.g. gas, water, electricity, telecommunications;
- Worksite Safety Traffic Management this Code provides guidance on how to conduct any works on a road in Victoria and supports the engagement of appropriately trained and qualified persons to carry out the works or direct traffic;
- Code of Practice for Road Management Plans this code provides practical guidance to road authorities in the making of road management plans; and
- any new Code of Practice established under the Act.

3.2 Council responsibilities

Under the *Act*, Council is the "Co-ordinating and Responsible Road Authority" for municipal roads within the City of Glen Eira as set out in the Register.

Council is also the "Responsible Road Authority" for some areas and assets on Department of Transport (previously VicRoads) arterial roads (refer to section 2.2.1).

3.3 Obligations of road users

All road users have a duty of care under the *Road Safety Act 1986* (section 17A). Section 17A of the *Road Safety Act 1986* stipulates:

"17A Obligations of road users

- (1) A person who drives a motor vehicle on a highway must drive in a safe manner having regard to all the relevant factors.
- (2) A road user other than a person driving a motor vehicle must use a highway in a safe manner having regard to all the relevant factors.
- (2A) For the purposes of subsections (1) and (2) and without limiting their generality, the relevant factors include the following—
 - (a) the physical characteristics of the road;
 - (b) the prevailing weather conditions;
 - (c) the level of visibility;
 - (d) the condition of any vehicle the person is driving or riding on the highway;
 - (e) the prevailing traffic conditions;
 - (f) the relevant road laws and advisory signs;
 - (g) the physical and mental condition of the driver or road user.

Note The above factors are relevant to section 106 of the **Road Management Act 2004** (Matters which may be considered to constitute contributory negligence).

- (3) A road user must—
 - (a) take reasonable care to avoid any conduct that may endanger the safety or welfare of other road users:
 - (b) take reasonable care to avoid any conduct that may damage road infrastructure and non-road infrastructure on the road reserve;
 - (c) take reasonable care to avoid conduct that may harm the environment of the road reserve.
- (4) In subsection (3), *non-road infrastructure*, *road infrastructure* and *road reserve* have the same meanings as in section 3(1) of the **Road Management Act 2004**."

3.4 Effect of Road Management Plan

Section 39(4) of the *Act* provides that, by including provisions in the *Plan* relating to the performance of road management functions, Council is to be taken to have made a policy or policy decision in respect of those road management functions.

Section 103 of the *Act* provides:

"103 Policy defence

For the purposes of any proceeding to which this Division applies, an act or omission which is in accordance with a policy –

. . .

(b) determined by the relevant road authority under section 39 does not constitute a wrongful exercise or failure unless the policy is so unreasonable that no road authority in that road authority's position acting reasonably could have made that policy."

3.5 Roads and ancillary areas subject to this Plan

This *Plan* applies to those public roads listed in the Register.³ The Register is not a document incorporated into this *Plan* and is available on Council's website.

This *Plan* also applies to parts of arterial roads, where Council is the Responsible Road Authority for some areas and assets (such as pathways). Highways and arterial roads may also contain some ancillary areas that are the responsibility of Council.

3.5.2 Car parks, rights of way, laneways and unsealed road surfaces

Car parks included within the Register are those that the public has on-road access to and for which Council is responsible. The standards are consistent with those applicable to access roads. Council maintained car parks may be ancillary areas to arterial roads.

Off-road car parks and access roads are generally not included in the Register and hence this *Plan* is not applicable to the way in which Council manages and controls them.

Laneways and unsealed surfaces are not proactively inspected and Council responds to customer requests as per Appendix 3 – Defect intervention levels.

3.5.3 Trees and roadside vegetation

Trees and roadside vegetation included within this *Plan* only relate to vegetation that is either owned or managed by Council. Privately owned or managed vegetation is the responsibility of the relevant owner, who must ensure that clearance levels are maintained over roadways, footpaths or pathways as per clauses 69 and 70 of the *Community Local Law* – 2019.

³ Council's *Register of Public Roads* forms the "asset register" for the purposes of clause 7.2 of the *Code of Practice for Road Management Plans*.

Where practicable, clearances that are documented within Appendix 4 of this *Plan* will be maintained by Council within the documented intervention timeframes. All trees will be pruned in accordance with the Australian Standard for Pruning of Amenity Trees (AS. 4373-2007) at a minimum. Structural limbs and branches with a diameter that exceeds 250mm may not be removed from trees in situations whereby removal would have a negative impact on the health or structural integrity of the tree's canopy.

4. ROAD REGISTER

4.1 Requirement to list classification

The Act provides that a Register of Public Roads must include:4

"1 Matters which must be included in a register of public roads

The register must include:

. . .

(d) the classification, if any, of the public road.

..."

4.2 Information in Council's Register of Public Roads

4.2.1 Classification of roads

The Register records the name and classification of road assets that Council is responsible. The classifications are used in this *Plan* to differentiate standards for:

- · inspection frequencies; and
- response times.

(Council may also designate certain areas adjacent to a public road as ancillary areas. These areas are recorded in the Register.)

4.2.2 Other road authorities

The Register also records roads that Council has agreements in place for the management of roads that are the responsibility of other road authorities, such as state highways, arterial roads and municipal boundary roads. Details of the agreements between Council and other road authorities made pursuant to section 15 of the *Act* are also included in the Register and are referred to earlier in this *Plan*.

-

⁴ Section 1(d) of Schedule 1 Road Management Act 2004.

4.2.3 Changes to the Register

Council's Director Infrastructure and Open Space and Manager Project and Infrastructure are empowered under delegation to make additions, deletions and other amendments to the Register.

4.3 Road classification

Roads listed in the Register for which Council is the Coordinating Road Authority have been classified as:

Classification	Description		
Link	Roads of this classification primarily provide a linkage between significant residential, industrial and commercial nodes and/or the declared road network. These roads have an identifiable origin and destination (e.g. suburbs, industrial areas or places of significance).		
Collector	Roads of this classification primarily provide a route between and through residential, industrial and commercial areas and convey traffic to the urban link or arterial road network system.		
Access	A road, street, court or laneway that primarily provides direct access for abutting residential, industrial and commercial properties to their associated collector and link roads.		

Table 4: Road classification

The Glen Eira local road map, which is included in the Register, shows the location and classification of those local roads listed in the Register.

The Glen Eira local road map also shows the highways and arterial roads within the municipality for which VicRoads is the coordinating road authority.

4.4 Pathway classification

Pathways and ancillary areas are also listed in the Register. Council has developed and implemented the following pathway classification:

Page 20

Classification	Description
High	Generally areas of high pedestrian use, for example, major activity centres, great walking streets.
Medium	Generally areas of moderate pedestrian use, for example, neighbourhood activity centres, local shopping centres, links and collectors roads.
Low	Generally, areas of low pedestrian use, for example, access roads.

Table 5: Pathway classification

The pathway classification map, which is included in the Register, shows the location and classification of the pathways.

Council is also responsible for the inspection, repair and maintenance of pathways on roads where the Department of Transport (previously VicRoads) is the Coordinating Road Authority. These pathways may be classified as high, medium or low depending on use.

4.5 Roads and rights of way not listed in the Register

Those municipal roads and unconstructed rights of way or those rights of way which Council does not regard as being reasonably required for general public use are not included in the Register, in accordance with Council's *Register of Public Roads Policy*. They are therefore discretionary and not subject to this *Plan*.

5. PERFORMANCE STANDARDS DETERMINED BY COUNCIL

Council sets the performance standards for the following operational activities within the road reserve:

- defect inspections;
- condition inspections;
- defect intervention levels;
- emergency response times; and
- reactive response to defects exceeding intervention levels.

5.1 Objectives of performance standards

The establishment of performance standards is to:

- address public safety by ensuring any defects are within a reasonable tolerance; and
- allow for long-term planning of road infrastructure.

5.2 Standards relating to inspections

Inspections are defined by four factors:

- reactive non-emergency;
- reactive emergency;
- planned inspections; and
- response to incidents.

The performance standards developed by Council apply to all assets identified in this *Plan*. The standards take into account the inspection type, intervention levels, asset classifications, response activity, supporting processes and response times.

Appendix 1 – Asset inspection types sets out Council's inspection requirements under this *Plan*.

5.3 Defects and condition inspections

Performance standards in relation to defect inspections take into consideration the available resources. The defects and inspection frequencies are defined in Appendix 2 – Inspection frequencies with the subsequent process workflows identified in Appendix 4 – Roadside vegetation inspection frequencies and response times.

Appendix 3 – Intervention levels and response times sets out the response times within which repairs will be carried out for particular defects for particular classifications of assets.

Condition inspections of Council's assets are performed over a four-year period for the asset portfolio. They will generally precede the update of the Road Asset Management Plan.

5.4 Emergency response

In addition to the scheduled inspections and the works that flow from them, Council provides an emergency response in circumstances where an emergency inspection is warranted.

Action	Response time	Intervention level (i.e. action required if)	Intervention standard
Stakeholder telephones	Prompt		
or notifies on the Snap	acknowledgement		
Send Solve App or			
attends Council's			
Customer Service Centre			
and reports a potential threat to safety of			
pedestrians or property			
or obstructions and			
substances blocking			
traffic			
Customer Service Centre	Prompt recording		
or after-hours officer			
records report			
Assess from any	Prompt preliminary	If asset is not Council's	
available material	assessment	responsibility, advise	
whether Council		works or Infrastructure	
responsibility		Manager responsible for	
		asset (if practicable)	
Initial inspection by	Inspection carried out		
Council	within 24 hours of		
	recording of request and		
	being qualified as an		
Determine if asset	emergency At time of initial	If asset is not Council's	
involved is responsibility	inspection	responsibility, advise	
of Council ⁵	mapconon	works or Infrastructure	
oi courion		Manager responsible for	
		asset (if practicable)	

⁵ Council is not responsible for providing an after-hours or emergency response service for utility companies, their agents or private contractors.

Action	Response time	Intervention level (i.e. action required if)	Intervention standard
Assess whether emergency situation exists	At time of initial inspection	If exceeds defect intervention level for the type of asset involved (or equivalent if defect not of type listed) and presents an immediate threat to the public property; or something prevents the flow of traffic on a road listed on Council's Public Road Register and (if relevant) it is apparent relevant Infrastructure Manager will not respond ⁶	Initiate repair or rectification works in line with relevant specified timeframes and where imminent risk of personal injury and/or property damage exists provide appropriate warning with barricades and/or signs until such time as repair/rectification works can be conducted
Follow up inspection	At regular intervals consistent with degree of risk	If initial repair included erection of barricades and/or signs	Ensure ongoing effectiveness of barricades and/or signs
Follow up repair	Within response time for repair of defect within asset(s) of type affected – Appendix 3 – Defect intervention levels	If not reinstated on initial inspection	Repair to standard specified in this <i>Plan</i> for asset(s) of type affected

Table 6: Work response procedures

5.5 Force majeure

Council will make every endeavour to meet all aspects of this *Plan*.

However, in the event of natural disasters and other events (including, but not limited to, fires, floods and droughts, together with human factors such as lack of Council staff or suitably qualified contractors) and noting the principles set out in section 83 of the *Wrongs Act 1958*, as amended, Council's Chief Executive Officer reserves the right to suspend compliance with this *Plan*, wholly or in part.

In the event that Council's Chief Executive Officer decides to suspend compliance with this *Plan*, he or she will write to the Director of Assets and Facilities and inform that person that some or all of this *Plan* is being suspended for a period specified in writing.

Road Management Plan 2021

Page 24

⁶ However, where Council becomes aware of an emergency or dangerous situation on a road, it may take action to mitigate the risk to the community and then seek reimbursement of costs from the appropriate party.

6. MANAGEMENT SYSTEM

6.1 Legislative provision

Section 52 of the *Act* provides:

"52. Contents of a road management plan

(1) A road management plan—

...

(b) may include details of the management system that a road authority proposes to implement in the discharge of its duty to inspect, maintain and repair public roads for which the road authority is the coordinating road authority or the responsible road authority."

This section of the *Plan* summarises the current Council management system.

6.2 Council's management system

Council's management system is used to fulfill the role of the road authority. The management system is a combination of people, equipment, communications, computer applications, performance standards, guidelines and procedures.

Council has established a reliable and robust IT-based system for the management, tracking and traceability of the defect inspections and rectifications. It includes the receipt of customer complaints, supporting documentation and issue of works orders. The IT system consists of the following applications:

- confirm asset management software; and
- pathway customer request software.

This application is the repository for asset data and permits Council to record maintenance information against each asset, allowing Council to more readily track and analyse work undertaken in the field.

Inspection information is recorded during each inspection. This information is uploaded into the asset management software and recorded against the asset.

The following Figure 5 provides an overview of the management system, illustrating the workflow processes involved together with the information flows supporting the workflows.

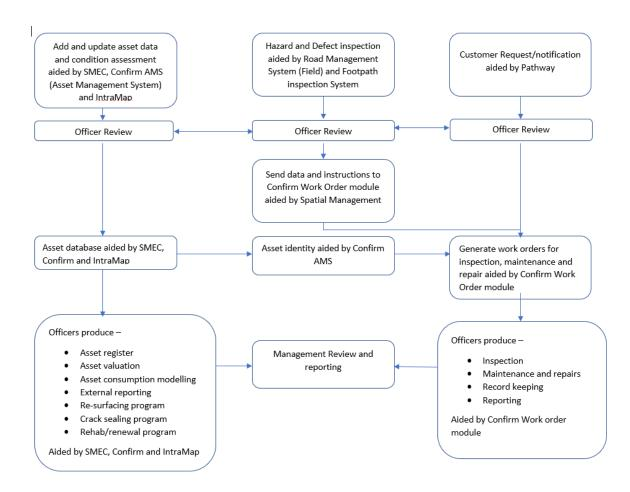


Figure 5: Overview of management system

6.3 Dealing with customer requests

Council operates a computerised customer request management system to log, track and monitor the process of complaints and service requests made by residents and other persons.

Council's Customer Service Unit is the first point of contact for people making a complaint or requesting some form of action in relation to the road and drainage maintenance matters.

Customer action requests concerning the road and drainage maintenance function will be forwarded electronically to the Council Asset Inspector, who will respond to requests and arrange to carry out the required works in accordance with the timeframes stipulated in this *Plan*, as shown in Appendix 2.

The overall high-level management system flow chart is provided in Appendix 4 – Roadside vegetation inspection frequencies and response times.

7. MANAGEMENT TACTICS

7.1 Council's road-related programs

Council has a number of different, but concurrent, programs functioning or scheduled to operate in relation to roads and road-related infrastructure.

The programs currently functioning are detailed in the following sections.

7.2 The inspection programs

This section of the *Plan* lists the programmed or scheduled defect inspections carried out in respect of road-related infrastructure, which are then actioned within the response times allowed for in this *Plan*.

7.2.1 Defect inspections — roads

The first table in Appendix 2 – Inspection frequencies sets out the inspections that are carried out in relation to roads in order to identify defects in:

- road pavements;
- kerbs and channels:
- traffic management devices;
- drainage pits; and
- · regulatory signs

7.2.2 Defect inspections — pathways

The second table in Appendix 2 – Inspection frequencies sets out the inspections that are carried out for pathways in roads and in some ancillary areas.

7.3 The repair programs

These repair programs are ongoing on a daily basis and cover:

- pothole patching;
- · repairs to bituminous surfacing; and
- repairs to laneway surfacing

as described in Appendix 3 – Intervention levels and response times.

7.3.2 Kerb and channel repairs program

This program covers repairs to kerbs and channels described in Appendix 3 – Intervention levels and response times.

The emphasis and priority of this program is to repair defects that may affect the public interest by causing injury or loss to persons or their property. For this reason, defects that result in a displacement of one kerb and channel segment relative to another are generally given a higher priority.

7.3.3 Ancillary items repairs program

This describes the repairs carried out to:

- · drainage pits, including pit frames and insert lids; and
- · regulatory signs.

7.3.4 Pathway repair program

Appendix 3 – Defect intervention levels also describes the repairs carried out to pathways under this program.

7.3.5 Trees and roadside vegetation

This program covers all the Council managed vegetation on roadsides and pathways. Work carried out to manage risk involves:

- pruning trees or removing a part of a tree;
- raising crowns of trees;
- crown pruning young trees; and
- maintaining sightlines for vehicles, pedestrians, roadside signage and traffic lights

on State highways, arterial roads, municipal roads and over driveways, footpaths and nature strips. Appendix 4 covers intervention levels, inspection types and frequencies and response times.

7.4 Maintenance/reconstruction/renewal programs

Road-related maintenance, reconstruction and renewal programs are typically performed under Council's capital works programs. The extent to which repair, such as pothole patching, has been carried out (along with many other factors) is considered when determining the projects that are to be included in the capital works programs.

The fact that reconstruction is carried out on a multi-year cycle does not mean that any particular road or pathway will be reconstructed within any particular year. It means that it will be included in Council's prioritising process, and, subject to community safety, be considered as part of Council's budgetary and resource allocation decisions.

7.5 Plan does not always require action on part of Council

This *Plan* provides as follows:

7.5.1 Liability of road authority

Section 107 of the *Road Management Act* provides:

"107 Liability of road authority

A road authority does not have a statutory duty or a common law duty to perform road management functions in respect of a public highway which is not a public road or to maintain, inspect or repair the roadside of any public highway (whether or not a public road)."

By definition, the "roadside" includes nature strips, parking signs, street trees, street lighting and vehicle crossings, excluding the pathway section of vehicle crossings.

7.5.2 Council is not responsible for assets owned or works by utility authorities or other authorities

Authorities other than Council own and control assets within road reserves.

Many openings to the surface of the road pavement or pathway are the result of other authorities' works. In many instances, Council does not need to issue consent for the works to commence and will only receive advice from the works manager of the authority on completion of the permanent reinstatement. Council will not be aware of most works in progress jobs. Council is not responsible for the safety of the work site or the reinstatement of another authority's assets that are owned or controlled by that authority.

8. SUPPORTING DOCUMENTS

The following supporting documents, while complementary, do not form a part of this *Plan*.

8.1 Technical guides

- International Infrastructure Management Manual, IIMM 6th Edition 2020, the global standard Infrastructure Management. Institute of Public Works Engineering Australia;
- ii. Local Government (General) Regulations, 2015, Public Records Office Victoria;
- iii. Road Reserve Risk Management Statement of Principles 2002, Civic Mutual Plus:
- vi. Risk Management Guidelines, VicRoads; and
- v. Risk Management Standard, AS/NZS ISO 31000:2009.

8.2 Council documents and procedures

Relevant Council engineering drawings and standards for design and construction are listed in the appropriate asset management plan.

Other relevant Council documents and procedures include:

- a. Glen Eira Council Plan;
- b. Glen Eira Annual Budget;
- c. Glen Eira Policy No. 8.2 Asset Management;
- d. Glen Eira Policy No. 8.14 Traffic Management Plans;
- e. Glen Eira Local Law 2009; and
- f. Glen Eira Asset Management Strategy.

8.3 Asset management plans

Council produces asset management plans for all major categories of infrastructure assets, including road-related assets. These asset management plans are developed and updated in accordance with the guidelines of the *International Infrastructure Management Manual*, *International Edition* (2020).

8.4 Updating and improving this Plan

It is proposed that this *Plan* be formally reviewed every four years. It will be maintained as a public document and will be subject to continuous improvement. An up-to-date copy can be viewed during normal business hours at Council's offices. Where developments necessitate significant changes to this *Plan*, the amended *Plan* will go through the Council approval and public consultation process required by the *Act*.

Appendix 1 – Asset inspection types

Inspection	type ⁷	Trigger(s)	Response time	Purpose	Recording
Reactive defect inspection – non-emergency	Defect	Customer request report from field staff	Respond (inspect and assess) within five days of receiving request	Conducted in order to ascertain: (a) whether the asset in question is the responsibility of Council; (b) whether a defect exists; and (c) if so, whether it has reached an intervention level specified in this Plan.	requirements standard Recording to identify specific defect, including location, time first reported, time inspected and by whom, subsequent action and time of completion.
Reactive defect inspection – emergency	Defect	Customer request	Respond within 24 hours of recording of request and being qualified as emergency.	Reactive defect inspection where the person reporting the defect qualifies the defect as emergency based on Council's pathways customer request system checklist.	Recording to identify specific defect, including location, time first reported, time inspected and by whom, subsequent action and time of completion.
Safety Inspection -	Defect	Inspection schedule	As per Appendices 2 and 4	Inspection undertaken in accordance with a formal inspection schedule to identify defects and determine if they have reached an intervention level specified in this <i>Plan</i> .	A record of the inspection of the location of the defect is to be completed detailing the name of the inspector, the inspection date and street/road name and a description of any defects found that have reached the specified intervention levels defined this <i>Plan</i> . In addition, a notation must be recorded of any street/road inspected where no defect was apparent.

Appendix 2 – Inspection frequencies

	DEFECT INSPECTION	ON FREQUENCY – ROADS AN	D RIGHTS OF WAY
ASSET	LINK AND COLLECTOR ROAD	ACCESS ROADS	RIGHTS OF WAY
	DEFECT INSPECTION	DEFECT INSPECTION	
Pavement	Annually	Three years	Reactive inspection
Kerb and channel	Annually	Three years	Reactive inspection
Traffic management devices	Annually	Three years	N/A
Drainage pits	Annually	Three years	Reactive inspection
Regulatory and warning signs, pedestrian guide Rails, Safety Barriers and bollards.	Annually	Three years	Reactive inspection

	DEFECT INSPECTION FREQUENCY - PATHWAYS				
ASSET	PATHWAY CLASSIFICATION				
	HIGH	HIGH MEDIUM LOW			
All pathways in road reserves, shopping and activity centres	Six months	Annually	Three years		

The pathways classification map is generated from the Council asset management system CONFIRM and the GIS.

A list of pathways is also included in the *Asset Management Plan* for pathways. This list contains details on the location, type and quantity of pathways in road reserves.

Road Management Plan 2021

Appendix 3 – Intervention levels and response times(from receipt of report by Council)

ROAD PAVEMENTS			
Defect type	Road classification	Defect intervention level	Response times
Sealed road surface defect	Link	Pothole depth greater than 50mm and any dimension greater than 300mm	Within five days
	Collector		Within five days
	Access		Within 10 days
Unsealed road surface defect	Access	Pothole depth greater than 100mm and any dimension greater than 300mm.	Within 20 days
Right of way surface defect	Access	Any abrupt and significant distortion in surface level of a height differential of greater than 150mm.	Within 30 days

KERBS AND CHANNELS			
Defect type	Road classification	Defect intervention level	Response times
	Link		Within 10 days
Kerb and channel alignment defect	Collector	Step or misalignment greater than 100mm.	Within 10 days
	Access		Within 60 days

TRAFFIC MANAGEMENT DEVICES			
Defect type	Road classification	Defect intervention level	Response times
	Link	Stan or missligament greater than 100mm	Within 10 days
Kerb and channel alignment defect	Collector	Step or misalignment greater than 100mm.	Within 10 days
	Access		Within 60 days
	Link		Within five days
Sealed road surface (trafficable) Defect	Collector	Pothole depth or depression greater than 50mm and any dimension greater than 300mm.	Within five days
	Access		Within 10 Days

ANCILLIARY ITEMS			
Defect type	Road classification	Defect intervention level	Response times
Water on road	Link	Blocked pits causing water to pond on traffic lane	Within five days
	Collector	greater than 100mm.	Within five days

ANCILLIARY ITEMS			
Defect type	Road classification	Defect intervention level	Response times
	Access		Within five days
Damaged drainage pit lid or grate	All	Grate or lid dislodged or failed	Within two days
	All	Pit lid missing	As per emergency
Regulatory sign or warning sign illegible	Link		Within five days
	Collector	Sign missing, facing wrong way, or greater than 50 per cent illegible (due to damage, vandalised or fading) at 100m under low beam or in daylight.	Within five days
	Access		Within 20 days
Pedestrian guide rails, safety barriers and bollards.	Link and collector	Missing, damaged or vandalised	Within 15 days
	Access		Within 30 days
Traffic signal fault	All	One or more signals not working or facing the wrong way.	Within one day

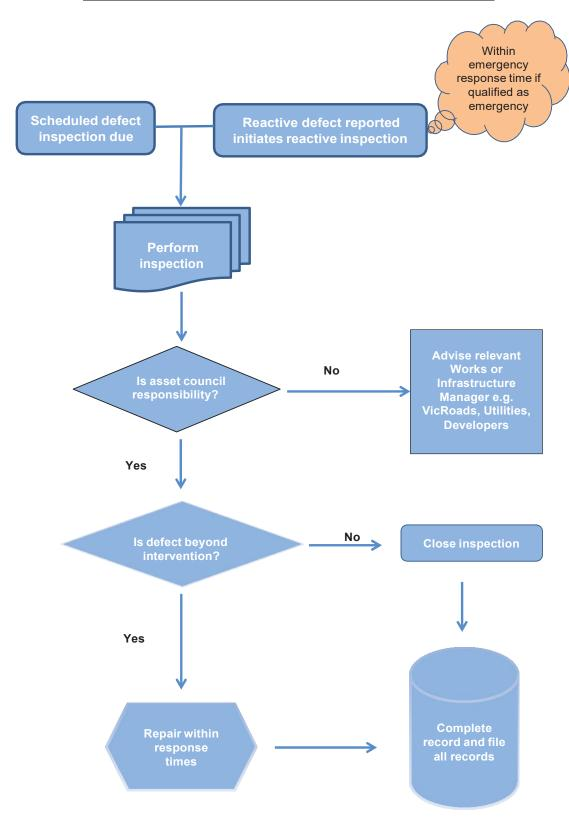
PATHWAYS			
Defect type	Road classification	Defect intervention level	Response times
Pathway defect	High	Step or misalignment greater than 25mm	Within 10 days
	Medium	or;	Within 20 days
	Low	cracks greater than 25mm and 1m long	Within 60 days

Appendix 4 – Roadside vegetation inspection frequencies and response times

Vegetation type	Description	Request/works type	Inspection frequencies and response times
Roadside vegetation (Council	All Council managed trees will have pruning works carried out to maintain a minimum of 4.0m clearance over carriageways, 3.0m and not greater than 3.5m over driveways, footpaths and nature strips.	Periodic inspection and works program.	Within two years
Managed)	Raising the crowns of trees located on state highways to a minimum height of 4.5m. This will apply only to the trees on the outer separator or nature strip that overhang the main carriageway.	Reactive inspection from customer enquiry.	Within 14 days of customer report
	 Appropriate sightlines will be maintained for vehicles and pedestrians for roadways, footpaths, intersections, and driveways. Appropriate sightlines will be maintained for roadside signage and traffic lights. 	Works generated from a reactive inspection.	Within 30 days
		Immediate hazard (fallen branch or entire tree over traffic lane or roadway).	As per emergency
Pathway	All Council managed trees will have pruning works carried out to maintain a minimum of 3.0m and not greater than 3.5m over pedestrian and bicycle paths.	Reactive inspection from customer enquiry.	Within 14 days
vegetation (Council managed)		Works generated form a reactive inspection.	Within 30 days
		Immediate hazard (fallen branch or entire tree over pathway).	As per emergency

Appendix 5 - Council workflows

High-level management system decision-making workflow



GLOSSARY OF TERMS

This *Plan* uses words and terms which need to be understood. These words and terms are defined below. Where a word or term is defined in the *Act*, this is indicated by a footnote, and the word or term has the same meaning in this *Plan* as in the *Act*.

Please note, where this *Plan* refers to a Council staff member, the reference includes a member of Council staff holding, acting in or performing the duties of the office or position (including by succession) described.

Term	Meaning
Ancillary area ⁸	An area designated as an ancillary area by the coordinating road authority under section 18 of the <i>Act</i> , for example car parks.
	Example: Any area which is a "park and ride" car park, rest stop or scenic lookout could be designated as an ancillary area.
Day	A normal working day (i.e. Monday to Friday, excluding public holidays).
Defect	A localised failure or imperfection in an asset. Examples are a pothole in a road surface or a crack in the surface of a concrete pathway. Defects may be below the specified intervention level for the type of defect in the particular type of asset or may have reached the intervention level. ⁹
	A defect does not include the design of the asset or the construction of an asset in accordance with the design, whether or not such design is of a type currently used or allowed by Council and whether or not such design could be said to be deficient compared to current designs.
Emergency	Event or situation which is a source of imminent danger to the public or has the potential for imminent, significant impact to the safety of the public, including dangerous fallen trees/limbs, significant flooding and building/structural collapses that have impacted roads or pathways or remain dangerous.
Infrastructure Manager	Infrastructure Manager ¹⁰ means:
	(a) in relation to road infrastructure, the responsible road authority under section 37 of the <i>Act</i> ;

⁸ Sections 3 and 18 Road Management Act 2004.

-

⁹ It is central to this *Plan* that roads, pathways and other road infrastructure are not perfect or free of all hazards. Defects will not be rectified unless they have reached the intervention level specified in this *Plan*.

¹⁰ Section 3 Road Management Act 2004.

Term	Meaning	
	(b) in relation to non-road infrastructure, the person or body that is responsible for the provision, installation, maintenance or operation of the non-road infrastructure;	
	(c) in relation to road infrastructure, the responsible road authority under section 37 of the <i>Act</i> ; or	
	(d) in relation to non-road infrastructure, the person or body that is responsible for the provision, installation, maintenance or operation of the non-road infrastructure.	
Intervention action	Any action to conduct a temporary or permanent repair.	
Intervention level	The level at which the standards set out in this <i>Plan</i> require intervention action to be taken as deemed reasonable by Council (Refer 5.3, pages 27 and 28).	
Maintenance (as that term is used in this <i>Plan</i>)	The work carried out on an asset on regular intervals to retain its condition and performance.	
Pathway ¹¹	A footpath, bicycle path or other area constructed or developed by a responsible road authority for use by members of the public other than with a motor vehicle but does not include any path:	
	(a) which has not been constructed by a responsible road authority; or	
	(b) which connects to other land.	
	Examples: A footpath or bicycle path constructed on a road reserve by a responsible road authority for use by the general public would be a pathway. A foot trodden track over roadside land or a path that connects from a roadway or footpath to privately owned land would not be a pathway.	
Reactive defect inspection	A defect inspection in response to a report by a member of the public or a Council employee or contractor. It is conducted in order to ascertain (a) whether the asset in question is the responsibility of Council (b) whether a defect exists and (c) if so, whether it has reached an intervention level specified in this <i>Plan</i> .	
Register/Road Register	Council's Register of Public Roads as kept under section 19 of the <i>Act</i> .	

¹¹ Section 3 Road Management Act 2004.

Term	Meaning
Repair ¹²	The taking of any action to remove or reduce a risk arising from a defect in a roadway, pathway or road-related infrastructure, including:
	(a) reinstating a road to its former standard following works to install any infrastructure;
	(b) reinstating a road to its former standard following deterioration or damage;
	(c) providing a warning to road users of a defect in a roadway, pathway or road-related infrastructure,
	(d) providing a barricade
	but does not include the upgrading of a roadway, pathway or road-related infrastructure.
	Example: Filling in a pothole in a roadway, resurfacing the roadway and erecting a warning sign would be actions to repair the road.
Response time	The time by which a response is due, as set out in the Appendices.
Road infrastructure	The infrastructure which forms part of a roadway or pathway and includes structures forming part of the roadway or pathway and materials from which a roadway or pathway is made.
Road pavement	Part of a road which is sealed and intended for the use of motor cars and other vehicles.
Road-related infrastructure ¹³ (which is a part of the road infrastructure)	Infrastructure that is installed or constructed by the relevant road authority (being Council or its predecessors) for road-related purposes to:
	(a) facilitate the operation or use of the roadway or pathway;
	(b) support or protect the roadway or pathway; or
	(c) calm or manage traffic.
	Examples: A traffic control sign, traffic light, traffic island or other traffic management device, road drain or embankment would be road-related infrastructure. A noise wall, gate, post or board installed on the road reserve by the relevant road authority for road-related purposes would be road-related infrastructure.

¹² Section 3 Road Management Act 2004.

¹³ Section 3 Road Management Act 2004.

Term	Meaning
Road reserve ¹⁴	All of the area of land that is within the boundaries of a road.
Roadside ¹⁵	Any land that is within the boundaries of a road (other than the shoulders of the road) which is not a roadway or a pathway and includes the land on which any vehicle crossing or pathway which connects from a roadway or pathway on a road to other land has been constructed.
Roadway ¹⁶	Roadway ⁶ means:
	(a) in the case of a public road, the area of the public road that is open to or used by members of the public and is developed by a road authority for the driving or riding of motor vehicles; and
	(b) in the case of any other road, the area of the road within the meaning of "road" in section 3(1) of the <i>Road Safety Act 1986</i>
	but does not include a driveway providing access to the public road or other road from adjoining land.
Traffic management device	A device or infrastructure intended to calm or manage traffic, such as a traffic island, speed cushion, speed hump or roundabout.
Vehicle crossing ¹⁷	The driveway and pathway which connects from a roadway or pathway on a road to other land.

Note: where this *Plan* refers to a Council delegate, it refers to a member of Council staff holding, acting in or performing the duties of the office or position (including by succession) described.

Road Management Plan 2021

Page 41

¹⁴ Section 3 Road Management Act 2004.

¹⁵ Section 3 Road Management Act 2004.

¹⁶ Section 3 Road Management Act 2004.

¹⁷ Contained within the definition of "roadside" in Section 3 of the *Road Management Act 2004*.



Glen Eira City Council

Corner Glen Eira and Hawthorn Roads, Caulfield

Mail address: PO Box 42 Caulfield South, 3162 Phone: (03) 9524 3333 Fax: (03) 9523 0339 mail@gleneira.vic.gov.au www.gleneira.vic.gov.au

National Relay Service

If you are deaf, hearing-impaired, or speech-impaired, we ask that you call us via the National Relay Service and then ask for (03) 9524 3333.

Online: https://internet-relay.nrscall.gov.au

Teletypewriter (TTY): 13 36 77 Speak and Listen: 1300 555 727

Social media

Glen Eira City Council:

www.facebook.com/GlenEiraCityCouncil

@cityofgleneira:

www.instagram.com/cityofgleneira www.instagram.com/gleneiraarts

Glen Eira arts, gallery and events:

www.facebook.com/gleneiraarts

Glen Eira Leisure:

www.facebook.com/GESAConline https://www.instagram.com/gleneiraleisure www.twitter.com/GESAConline

Glen Eira Libraries and Learning Centres:

www.facebook.com/GlenEiraLibraries https://www.instagram.com/gleneiralibraries

Glen Eira sustainable living:

www.facebook.com/sustainablelivinggleneira

Glen Eira Youth Services:

www.facebook.com/GlenEiraYouthServices www.instagram.com/gleneirayouthservices

